

Viewpoint 60 | Panorama
Panorama composition panning south to west



Viewpoint 60 | Single Frame

View looking south from Owasco Bluffs Nature Preserve in the Town of Niles, Cayuga County

Landscape Similarity Zone: Agricultural/Rural Residential

**Distance Zone:** Middle Ground

**Visually Sensitive Resource(s):** VSR ID # 45. Owasco Bluffs Nature Preserve

**Coordinates:** 42.82773°N, 76.49421°W

**Elevation:** 923 feet

#### **Agricola Wind Project**

Towns of Scipio and Venice, Cayuga County, New York





**Viewpoint 61 | Panorama**Panorama composition panning south to west



Viewpoint 61 | Single Frame

View looking southwest from Owasco Bluffs Nature Preserve in the Town of Niles, Cayuga County

Landscape Similarity Zone: Agricultural/Rural Residential

**Distance Zone:** Middle Ground

**Visually Sensitive Resource(s):** VSR ID # 45. Owasco Bluffs Nature Preserve

Coordinates: 42.82904°N, 76.49461°W

**Elevation:** 911 feet

## **Agricola Wind Project**

Towns of Scipio and Venice, Cayuga County, New York





**Viewpoint 62 | Panorama**Panorama composition panning south to northwest



Viewpoint 62 | Single Frame

View looking south-southwest from Owasco Bluffs Nature Preserve in the Town of Niles, Cayuga County

Landscape Similarity Zone: Agricultural/Rural Residential

**Distance Zone:** Middle Ground

**Visually Sensitive Resource(s):** VSR ID # 45. Owasco Bluffs Nature Preserve

**Coordinates:** 42.82963°N, 76.49788°W

**Elevation:** 909 feet

Viewpoint selected for photosimulation development

### **Agricola Wind Project**

Towns of Scipio and Venice, Cayuga County, New York





**Viewpoint 63 | Panorama**Panorama composition panning south to west



Viewpoint 63 | Single Frame

View looking south from Owasco Bluffs Nature Preserve in the Town of Niles, Cayuga County

**Landscape Similarity Zone:** Owasco Lake

**Distance Zone:** Middle Ground

Visually Sensitive Resource(s): VSR ID # 45. Owasco Bluffs Nature Preserve, VSR ID # 50. Owasco Lake

**Coordinates:** 42.82948°N, 76.50237°W

Elevation: 762 feet

## **Agricola Wind Project**

Towns of Scipio and Venice, Cayuga County, New York





**Viewpoint 64** | Panorama Panorama composition panning south to west



Viewpoint 64 | Single Frame

View looking southwest from Valentine Road in the Town of Niles, Cayuga County

Landscape Similarity Zone: Agricultural/Rural Residential

**Distance Zone:** Middle Ground

**Visually Sensitive Resource(s):** None Identified

**Coordinates:** 42.81703°N, 76.47086°W

Elevation: 1,179 feet


#### **Agricola Wind Project**

Towns of Scipio and Venice, Cayuga County, New York





**Viewpoint 65 | Panorama**Panorama composition panning south to northwest



Viewpoint 65 | Single Frame

View looking southwest from Rockefeller Road in the Town of Niles, Cayuga County

Landscape Similarity Zone: Agricultural/Rural Residential

**Distance Zone:** Middle Ground

**Visually Sensitive Resource(s):** None Identified

**Coordinates:** 42.80582°N, 76.47857°W

Elevation: 1,057 feet

Viewpoint selected for photosimulation development

### **Agricola Wind Project**

Towns of Scipio and Venice, Cayuga County, New York





Viewpoint 66 | Panorama Panorama composition panning southwest to northwest



Viewpoint 66 | Single Frame

View looking west from Rockefeller Road in the Town of Moravia, Cayuga County

Landscape Similarity Zone: Agricultural/Rural Residential

**Distance Zone:** Middle Ground

**Visually Sensitive Resource(s):** None Identified

Coordinates: 42.77352°N, 76.45971°W

**Elevation:** 950 feet

#### **Agricola Wind Project**

Towns of Scipio and Venice, Cayuga County, New York





Viewpoint 67 | Panorama
Panorama composition panning southwest to northwest



Viewpoint 67 | Single Frame

View looking west from Owasco Road in the Town of Moravia, Cayuga County

**Landscape Similarity Zone:** Forest

**Distance Zone:** Middle Ground

**Visually Sensitive Resource(s):** VSR ID # 46. Owasco Flats Nature Preserve

Coordinates: 42.75303°N, 76.45408°W

Elevation: 741 feet

## **Agricola Wind Project**

Towns of Scipio and Venice, Cayuga County, New York





Viewpoint 68 | Panorama
Panorama composition panning southwest to northwest



Viewpoint 68 | Single Frame

View looking west from Riley Road in the Town of Moravia, Cayuga County

Landscape Similarity Zone: Agricultural/Rural Residential

**Distance Zone:** Middle Ground

**Visually Sensitive Resource(s):** None Identified

**Coordinates:** 42.75891°N, 76.44436°W

Elevation: 1,115 feet

## **Agricola Wind Project**

Towns of Scipio and Venice, Cayuga County, New York





**Viewpoint 69 | Panorama**Panorama composition panning south to west



Viewpoint 69 | Single Frame

View looking southwest from Grange Hall Road in the Town of Niles, Cayuga County

Landscape Similarity Zone: Agricultural/Rural Residential

**Distance Zone:** Background

Visually Sensitive Resource(s): VSR ID # 40. Weedsport Winter Wanderers Snowmobile Trail

**Coordinates:** 42.80746°N, 76.44508°W

Elevation: 1,452 feet

#### **Agricola Wind Project**

Towns of Scipio and Venice, Cayuga County, New York





Viewpoint 70 | Panorama Panorama composition panning south to west



Viewpoint 70 | Single Frame

View looking southwest from Oak Hill Road in the Town of Niles, Cayuga County

Landscape Similarity Zone: Agricultural/Rural Residential

**Distance Zone:** Middle Ground

Visually Sensitive Resource(s): VSR ID # 40. Weedsport Winter Wanderers Snowmobile Trail

**Coordinates:** 42.78498°N, 76.43350°W

Elevation: 1,468 feet

## **Agricola Wind Project**

Towns of Scipio and Venice, Cayuga County, New York





Viewpoint 71 | Panorama
Panorama composition panning south to northwest



Viewpoint 71 | Single Frame

View looking west from Jugg Street in the Town of Moravia, Cayuga County

Landscape Similarity Zone: Agricultural/Rural Residential

**Distance Zone:** Background

Visually Sensitive Resource(s): VSR ID # 114. Hall Cemetery

**Coordinates:** 42.76470°N, 76.40889°W

Elevation: 1,439 feet

Viewpoint selected for photosimulation development

### **Agricola Wind Project**

Towns of Scipio and Venice, Cayuga County, New York





Viewpoint 72 | Panorama
Panorama composition panning southwest to northwest



Viewpoint 72 | Single Frame

View looking west from Oak Hill Road in the Town of Moravia, Cayuga County

Landscape Similarity Zone: Agricultural/Rural Residential

**Distance Zone:** Middle Ground

**Visually Sensitive Resource(s):** None Identified

**Coordinates:** 42.73406°N, 76.41887°W

Elevation: 1,250 feet

## **Agricola Wind Project**

Towns of Scipio and Venice, Cayuga County, New York





Viewpoint 73 | Panorama

Panorama composition panning southwest to northwest



Viewpoint 73 | Single Frame

View looking west from Intersection of North Main Street and West Avenue in the Town of Moravia, Cayuga County

Landscape Similarity Zone: Village

**Distance Zone:**Background

Visually Sensitive Resource(s): VSR ID # 14. North Main Street Historic District, VSR ID # 58. Village of Moravia

**Coordinates:** 42.71580°N, 76.42191°W

Elevation: 740 feet

## **Agricola Wind Project**

Towns of Scipio and Venice, Cayuga County, New York





**Viewpoint 74 | Panorama**Panorama composition panning southwest to northwest



Viewpoint 74 | Single Frame

View looking west from Dresserville Road in the Town of Moravia, Cayuga County

**Landscape Similarity Zone:** Hamlet

**Distance Zone:**Background

Visually Sensitive Resource(s): VSR ID # 62. Hamlet of Montville

**Coordinates:** 42.71434°N, 76.40392°W

Elevation: 972 feet

## **Agricola Wind Project**

Towns of Scipio and Venice, Cayuga County, New York





**Viewpoint 75 | Panorama**Panorama composition panning west to northeast



Viewpoint 75 | Single Frame

View looking northwest from Moravia School Field in the Town of Moravia, Cayuga County

**Landscape Similarity Zone:** Village

**Distance Zone:** Background

**Visually Sensitive Resource(s):** VSR ID # 55. Millard Fillmore Elementary School, VSR ID # 58. Village of Moravia

**Coordinates:** 42.70355°N, 76.41825°W

**Elevation:** 756 feet

Viewpoint selected for photosimulation development

### **Agricola Wind Project**

Towns of Scipio and Venice, Cayuga County, New York





**Viewpoint 76 | Panorama**Panorama composition panning west to north



Viewpoint 76 | Single Frame

View looking northwest from Intersection of Tollgate Hill Road and Cloverleaf Road in the Town of Locke, Cayuga County

Landscape Similarity Zone: Agricultural/Rural Residential

**Distance Zone:**Background

Visually Sensitive Resource(s): VSR ID # 43. Fillmore Golf Club, VSR ID # 99. Fillmore Glen State Park

**Coordinates:** 42.68941°N, 76.40806°W

Elevation: 1,151 feet

## **Agricola Wind Project**

Towns of Scipio and Venice, Cayuga County, New York





**Viewpoint 77** | Panorama Panorama composition panning east to southwest



Viewpoint 77 | Single Frame

View looking south from State Route 34 in the Town of Fleming, Cayuga County

Landscape Similarity Zone: Agricultural/Rural Residential

**Distance Zone:** Background

Visually Sensitive Resource(s): VSR ID # 51. NYS Route 34

Coordinates: 42.84924°N, 76.57504°W

Elevation: 888 feet

## **Agricola Wind Project**

Towns of Scipio and Venice, Cayuga County, New York





**Viewpoint 78** | Panorama Panorama composition panning east to south



Viewpoint 78 | Single Frame

View looking southeast from State Route 34B in the Town of Fleming, Cayuga County

Landscape Similarity Zone: Agricultural/Rural Residential

**Distance Zone:** Background

Visually Sensitive Resource(s): VSR ID # 52. NYS Route 34B

**Coordinates:** 42.83949°N, 76.60746°W

**Elevation:** 891 feet


## **Agricola Wind Project**

Towns of Scipio and Venice, Cayuga County, New York





**Viewpoint 79** | Panorama
Panorama composition panning northeast to southeast



Viewpoint 79 | Single Frame

View looking east from Sherwood Road in the Town of Ledyard, Cayuga County

Landscape Similarity Zone: Agricultural/Rural Residential

**Distance Zone:**Background

Visually Sensitive Resource(s): VSR ID # 9. Augustus Howland House, VSR ID # 32. Erie Canalway National Heritage Corridor

**Coordinates:** 42.76034°N, 76.64664°W

**Elevation:** 920 feet

### **Agricola Wind Project**

Towns of Scipio and Venice, Cayuga County, New York





**Viewpoint 80 | Panorama**Panorama composition panning northeast to southeast



Viewpoint 80 | Single Frame

View looking east from Poplar Ridge Road in the Town of Ledyard, Cayuga County

Landscape Similarity Zone: Agricultural/Rural Residential

**Distance Zone:**Background

Visually Sensitive Resource(s): VSR ID # 1. Jethro Wood House, VSR ID # 32. Erie Canalway National Heritage Corridor

**Coordinates:** 42.73797°N, 76.63172°W

**Elevation:** 991 feet

## **Agricola Wind Project**

Towns of Scipio and Venice, Cayuga County, New York





Viewpoint 81 | Panorama
Panorama composition panning north to east



Viewpoint 81 | Single Frame

View looking northeast from Center Road in the Town of Genoa, Cayuga County

Landscape Similarity Zone: Agricultural/Rural Residential

**Distance Zone:**Background

Visually Sensitive Resource(s): VSR ID # 32. Erie Canalway National Heritage Corridor

**Coordinates:** 42.65134°N, 76.58316°W

Elevation: 1,151 feet

## **Agricola Wind Project**

Towns of Scipio and Venice, Cayuga County, New York





Viewpoint 82 | Panorama
Panorama composition panning southeast to west



Viewpoint 82 | Single Frame

View looking south from Owasco Lake in the Town of Owasco, Cayuga County

**Landscape Similarity Zone:** Owasco Lake

**Distance Zone:**Background

Visually Sensitive Resource(s): VSR ID # 50. Owasco Lake

**Coordinates:** 42.85580°N, 76.51653°W

Elevation: 712 feet

Viewpoint selected for photosimulation development

#### **Agricola Wind Project**

Towns of Scipio and Venice, Cayuga County, New York





**Viewpoint 83 | Panorama**Panorama composition panning southeast to southwest



Viewpoint 83 | Single Frame

View looking south from Owasco Lake in the Town of Scipio, Cayuga County

**Landscape Similarity Zone:** Owasco Lake

**Distance Zone:** Middle Ground

Visually Sensitive Resource(s): VSR ID # 50. Owasco Lake

Coordinates: 42.82239°N, 76.51974°W

Elevation: 712 feet

## **Agricola Wind Project**

Towns of Scipio and Venice, Cayuga County, New York





**Viewpoint 84** | Panorama Panorama composition panning southeast to west



Viewpoint 84 | Single Frame

**Landscape Similarity Zone:** Owasco Lake

**Distance Zone:** Middle Ground

Visually Sensitive Resource(s): VSR ID # 50. Owasco Lake

**Coordinates:** 42.82207°N, 76.50224°W

Elevation: 712 feet

#### **Agricola Wind Project**

Towns of Scipio and Venice, Cayuga County, New York





**Viewpoint 85** | Panorama Panorama composition panning southeast to west



Viewpoint 85 | Single Frame

**Landscape Similarity Zone:** Owasco Lake

**Distance Zone:** Middle Ground

Visually Sensitive Resource(s): VSR ID # 50. Owasco Lake

**Coordinates:** 42.80138°N, 76.49773°W

Elevation: 712 feet

## **Agricola Wind Project**

Towns of Scipio and Venice, Cayuga County, New York





**Viewpoint 86 | Panorama**Panorama composition panning southeast to west



Viewpoint 86 | Single Frame

**Landscape Similarity Zone:** Owasco Lake

**Distance Zone:** Middle Ground

Visually Sensitive Resource(s): VSR ID # 50. Owasco Lake

**Coordinates:** 42.79325°N, 76.48311°W

Elevation: 712 feet

Viewpoint selected for photosimulation development

### **Agricola Wind Project**

Towns of Scipio and Venice, Cayuga County, New York





**Viewpoint 87 | Panorama**Panorama composition panning south to northwest



Viewpoint 87 | Single Frame

**Landscape Similarity Zone:** Owasco Lake

**Distance Zone:** Middle Ground

Visually Sensitive Resource(s): VSR ID # 50. Owasco Lake

**Coordinates:** 42.78306°N, 76.48182°W

Elevation: 712 feet

## **Agricola Wind Project**

Towns of Scipio and Venice, Cayuga County, New York





Viewpoint 88 | Panorama
Panorama composition panning south to northwest



Viewpoint 88 | Single Frame

**Landscape Similarity Zone:** Owasco Lake

**Distance Zone:** Middle Ground

Visually Sensitive Resource(s): VSR ID # 50. Owasco Lake

**Coordinates:** 42.78318°N, 76.47646°W

Elevation: 712 feet

#### **Agricola Wind Project**

Towns of Scipio and Venice, Cayuga County, New York





**Viewpoint 89 | Panorama**Panorama composition panning southeast to west



View looking west from Owasco Lake in the Town of Moravia, Cayuga County

# **Landscape Similarity Zone:** Owasco Lake

## **Distance Zone:** Middle Ground

# Visually Sensitive Resource(s): VSR ID # 50. Owasco Lake

## Coordinates: 42.77122°N, 76.46937°W

# Elevation: 712 feet

Viewpoint selected for photosimulation development

Viewpoint 89 | Single Frame

## **Agricola Wind Project**

Towns of Scipio and Venice, Cayuga County, New York





**Viewpoint 90 | Panorama**Panorama composition panning southwest to northwest



Viewpoint 90 | Single Frame

View looking west from Owasco Lake in the Town of Moravia, Cayuga County

**Landscape Similarity Zone:** Owasco Lake

**Distance Zone:** Middle Ground

Visually Sensitive Resource(s): VSR ID # 50. Owasco Lake

**Coordinates:** 42.75893°N, 76.46063°W

Elevation: 712 feet


#### **Agricola Wind Project**

Towns of Scipio and Venice, Cayuga County, New York





Viewpoint 91 | Panorama
Panorama composition panning east to southwest



Viewpoint 91 | Single Frame

View looking south from Gilling Road in the Town of Scipio, Cayuga County

Landscape Similarity Zone: Agricultural/Rural Residential

**Distance Zone:** Middle Ground

**Visually Sensitive Resource(s):** VSR ID # 141. John O'Harra Farmstead

**Coordinates:** 42.82503°N, 76.56116°W

Elevation: 1,094 feet

## **Agricola Wind Project**

Towns of Scipio and Venice, Cayuga County, New York





**Viewpoint 92 | Panorama**Panorama composition panning northeast to south



Viewpoint 92 | Single Frame

View looking southeast from Eddy Cemetery in the Town of Scipio, Cayuga County

Landscape Similarity Zone: Agricultural/Rural Residential

**Distance Zone:** Middle Ground

Visually Sensitive Resource(s): VSR ID # 95. Eddy Cemetery

**Coordinates:** 42.79931°N, 76.59775°W

Elevation: 1,037 feet

## **Agricola Wind Project**

Towns of Scipio and Venice, Cayuga County, New York





Viewpoint 93 | Panorama

Panorama composition panning east to southwest



Viewpoint 93 | Single Frame

View looking south from Ensenore Road in the Town of Scipio, Cayuga County

Landscape Similarity Zone: Agricultural/Rural Residential

**Distance Zone:** Middle Ground

Visually Sensitive Resource(s): VSR ID # 199. Ensenore Park

**Coordinates:** 42.79330°N, 76.50228°W

Elevation: 732 feet

## **Agricola Wind Project**

Towns of Scipio and Venice, Cayuga County, New York





**Viewpoint 94 | Panorama**Panorama composition panning northeast to south



Viewpoint 94 | Single Frame

View looking east from Evergreen Cemetery in the Town of Ledyard, Cayuga County

Landscape Similarity Zone: Agricultural/Rural Residential

**Distance Zone:** Middle Ground

Visually Sensitive Resource(s): VSR ID # 32. Erie Canalway National Heritage Corridor, VSR ID # 97. Evergreen Cemetery

**Coordinates:** 42.78362°N, 76.63495°W

**Elevation:** 962 feet

#### **Agricola Wind Project**

Towns of Scipio and Venice, Cayuga County, New York





**Viewpoint 95** | Panorama Panorama composition panning east to southwest



Viewpoint 95 | Single Frame

View looking southeast from Black Street in the Town of Scipio, Cayuga County

Landscape Similarity Zone: Agricultural/Rural Residential

**Distance Zone:** Middle Ground

**Visually Sensitive Resource(s):** VSR ID # 151. Merrifield Cobblestone House

**Coordinates:** 42.78284°N, 76.58476°W

Elevation: 1,055 feet

## **Agricola Wind Project**

Towns of Scipio and Venice, Cayuga County, New York





**Viewpoint 96A | Panorama**Panorama composition panning east to southwest



Viewpoint 96 | Single Frame

View looking southeast from Center Road in the Town of Scipio, Cayuga County

Landscape Similarity Zone: Agricultural/Rural Residential

**Distance Zone:** Middle Ground

Visually Sensitive Resource(s): VSR ID # 25. Scenic View from Center Road, VSR ID # 135. J. Akin Farmstead

**Coordinates:** 42.78399°N, 76.54611°W

Elevation: 1,289 feet

#### **Agricola Wind Project**

Towns of Scipio and Venice, Cayuga County, New York





Viewpoint 96B | Panorama

Panorama composition panning southeast to west



Viewpoint 96B | Single Frame

View looking south from Center Road in the Town of Scipio, Cayuga County

Landscape Similarity Zone: Agricultural/Rural Residential

**Distance Zone:** Middle Ground

Visually Sensitive Resource(s): VSR ID # 25. Scenic View from Center Road, VSR ID # 135. J. Akin Farmstead

**Coordinates:** 42.78399°N, 76.5461°W

Elevation: 1,289 feet


## **Agricola Wind Project**

Towns of Scipio and Venice, Cayuga County, New York





**Viewpoint 97A | Panorama**Panorama composition panning west to northeast



Viewpoint 97A | Single Frame

View looking west from State Route 34 in the Town of Scipio, Cayuga County

Landscape Similarity Zone: Agricultural/Rural Residential

**Distance Zone:** Foreground

Visually Sensitive Resource(s): VSR ID # 29. Scenic View from State Route 34, VSR ID # 51. NYS Route 34

**Coordinates:** 42.77136°N, 76.55817°W

Elevation: 1,153 feet

### **Agricola Wind Project**

Towns of Scipio and Venice, Cayuga County, New York





**Viewpoint 97B | Panorama**Panorama composition panning northeast to south



Viewpoint 97 | Single Frame

View looking northeast from State Route 34 in the Town of Scipio, Cayuga County

Landscape Similarity Zone: Agricultural/Rural Residential

**Distance Zone:** Foreground

Visually Sensitive Resource(s): VSR ID # 29. Scenic View from State Route 34, VSR ID # 51. NYS Route 34

**Coordinates:** 42.77136°N, 76.55817°W

Elevation: 1,153 feet

#### **Agricola Wind Project**

Towns of Scipio and Venice, Cayuga County, New York





**Viewpoint 98A | Panorama**Panorama composition panning southeast to west



Viewpoint 98A | Single Frame

View looking southeast from Wyckoff Road in the Town of Scipio, Cayuga County

Landscape Similarity Zone: Agricultural/Rural Residential

**Distance Zone:** Foreground

Visually Sensitive Resource(s): VSR ID # 72. Ames Farmhouse

**Coordinates:** 42.77902°N, 76.52866°W

Elevation: 1,289 feet

## **Agricola Wind Project**

Towns of Scipio and Venice, Cayuga County, New York





**Viewpoint 98B | Panorama**Panorama composition panning southeast to west



Viewpoint 98B | Single Frame

View looking southwest from Wyckoff Road in the Town of Scipio, Cayuga County

Landscape Similarity Zone: Agricultural/Rural Residential

**Distance Zone:** Foreground

Visually Sensitive Resource(s): VSR ID # 72. Ames Farmhouse

**Coordinates:** 42.77902°N, 76.52866°W

Elevation: 1,289 feet

# **Agricola Wind Project**

Towns of Scipio and Venice, Cayuga County, New York





**Viewpoint 99 | Panorama**Panorama composition panning north to southeast



Viewpoint 99 | Single Frame

View looking east from intersection of Sherwood Road and Black Street in the Town of Scipio, Cayuga County

Landscape Similarity Zone: Agricultural/Rural Residential

**Distance Zone:** Middle Ground

**Visually Sensitive Resource(s):** None Identified

**Coordinates:** 42.76386°N, 76.57957°W

Elevation: 1,061 feet

#### **Agricola Wind Project**

Towns of Scipio and Venice, Cayuga County, New York





**Viewpoint 100 | Panorama**Panorama composition panning northeast to south



View looking northeast from Black Street in the Town of Scipio, Cayuga County

Landscape Similarity Zone: Agricultural/Rural Residential

**Distance Zone:** Middle Ground

Visually Sensitive Resource(s): VSR ID # 109. Gould-Akin Cemetery

Coordinates: 42.75621°N, 76.57822°W

Elevation: 1,088 feet

## **Agricola Wind Project**

Towns of Scipio and Venice, Cayuga County, New York





Viewpoint 101 | Panorama
Panorama composition panning southeast to northwest



Viewpoint 101 | Single Frame

View looking west from Quarry Road in the Town of Niles, Cayuga County

Landscape Similarity Zone: Agricultural/Rural Residential

**Distance Zone:**Background

Visually Sensitive Resource(s): VSR ID # 35. Frozen Ocean State Forest

**Coordinates:** 42.78639°N, 76.43179°W

Elevation: 1,494 feet

## **Agricola Wind Project**

Towns of Scipio and Venice, Cayuga County, New York





Viewpoint 102 | Panorama

Panorama composition panning northeast to southeast



Viewpoint 102 | Single Frame

View looking east from Poplar Ridge Road in the Town of Venice, Cayuga County

**Landscape Similarity Zone:** Hamlet

**Distance Zone:** Middle Ground

Visually Sensitive Resource(s):
VSR ID # 63. Hamlet of Poplar Ridge,
VSR ID # 166. Poplar Ridge Friends
Meeting House,
VSR ID # 167. Poplar Ridge Historic
District

**Coordinates:** 42.73841°N, 76.61646°W

Elevation: 1,063 feet

### **Agricola Wind Project**

Towns of Scipio and Venice, Cayuga County, New York





**Viewpoint 103 | Panorama**Panorama composition panning north to southeast



Viewpoint 103 | Single Frame

View looking northeast from Ridgeway Cemetery in the Town of Venice, Cayuga County

Landscape Similarity Zone: Agricultural/Rural Residential

**Distance Zone:** Middle Ground

**Visually Sensitive Resource(s):** VSR ID # 176. Ridgeway Cemetery

**Coordinates:** 42.72371°N, 76.61777°W

Elevation: 1,046 feet

### **Agricola Wind Project**

Towns of Scipio and Venice, Cayuga County, New York





Viewpoint 104 | Panorama
Panorama composition panning west to northeast



Viewpoint 104 | Single Frame

View looking northwest from Long Hill Road in the Town of Venice, Cayuga County

Landscape Similarity Zone: Agricultural/Rural Residential

**Distance Zone:** Middle Ground

Visually Sensitive Resource(s): VSR ID # 77. Bennet House, VSR ID # 177. Rural Factory

**Coordinates:** 42.73934°N, 76.52524°W

Elevation: 1,288 feet

## **Agricola Wind Project**

Towns of Scipio and Venice, Cayuga County, New York





Viewpoint 105 | Panorama Panorama composition panning west to northeast



Viewpoint 105 | Single Frame

View looking north from Stewarts Corners Road in the Town of Venice, Cayuga County

Landscape Similarity Zone: Agricultural/Rural Residential

**Distance Zone:** Foreground

Visually Sensitive Resource(s): VSR ID # 200. Venice Baptist Church

**Coordinates:** 42.73699°N, 76.52305°W

Elevation: 1,293 feet

Viewpoint selected for photosimulation development

### **Agricola Wind Project**

Towns of Scipio and Venice, Cayuga County, New York





**Viewpoint 106 | Panorama**Panorama composition panning northwest to east



Viewpoint 106 | Single Frame

View looking northeast from Stewarts Corners Road in the Town of Venice, Cayuga County

Landscape Similarity Zone: Agricultural/Rural Residential

**Distance Zone:** Middle Ground

Visually Sensitive Resource(s): VSR ID # 75. Arnold Farmhouse

**Coordinates:** 42.72126°N, 76.51848°W

Elevation: 1,219 feet

## **Agricola Wind Project**

Towns of Scipio and Venice, Cayuga County, New York





Viewpoint 107 | Panorama
Panorama composition panning southeast to northwest



Viewpoint 107 | Single Frame

View looking southwest from Lyons Road in the Town of Venice, Cayuga County

Landscape Similarity Zone: Agricultural/Rural Residential

**Distance Zone:** Middle Ground

**Visually Sensitive Resource(s):** None Identified

**Coordinates:** 42.74819°N, 76.48327°W

Elevation: 1,235 feet

# **Agricola Wind Project**

Towns of Scipio and Venice, Cayuga County, New York





**Viewpoint 108 | Panorama**Panorama composition panning south to northwest



Viewpoint 108 | Single Frame

View looking west from Rockefeller Road in the Town of Moravia, Cayuga County

**Landscape Similarity Zone:**Owasco Flats

**Distance Zone:** Middle Ground

Visually Sensitive Resource(s): VSR ID # 88. Dennis Farmstead

**Coordinates:** 42.74694°N, 76.44782°W

Elevation: 728 feet

### **Agricola Wind Project**

Towns of Scipio and Venice, Cayuga County, New York





**Viewpoint 109 | Panorama**Panorama composition panning southwest to north



Viewpoint 109 | Single Frame

View looking northwest from Moravia Central School in the Village of Moravia, Cayuga County

**Landscape Similarity Zone:** Village

**Distance Zone:**Background

Visually Sensitive Resource(s):
VSR ID # 56. Moravia Junior-Senior
High School,
VSR ID # 58. Village of Moravia,
VSR ID # 153. Moravia Central School

**Coordinates:** 42.70752°N, 76.41744°W

Elevation: 742 feet

#### **Agricola Wind Project**

Towns of Scipio and Venice, Cayuga County, New York





Viewpoint 110 | Panorama
Panorama composition panning southwest to north



Viewpoint 110 | Single Frame

View looking northwest from Fillmore Glen State Park in the Town of Moravia, Cayuga County

**Landscape Similarity Zone:** Forest

**Distance Zone:** Background

Visually Sensitive Resource(s): VSR ID # 33. Fillmore Glen State Park, VSR ID # 96. Fillmore Glen State Park

**Coordinates:** 42.69847°N, 76.41530°W

Elevation: 796 feet

## **Agricola Wind Project**

Towns of Scipio and Venice, Cayuga County, New York





Viewpoint 111 | Panorama
Panorama composition panning west to northeast



Viewpoint 111 | Single Frame

View looking north Venice Cemetery in the Town of Venice, Cayuga County

Landscape Similarity Zone: Agricultural/Rural Residential

**Distance Zone:** Middle Ground

Visually Sensitive Resource(s): VSR ID # 91. East Venice Cemetery

**Coordinates:** 42.69039°N, 76.51172°W

Elevation: 1,163 feet

Viewpoint selected for photosimulation development

#### **Agricola Wind Project**

Towns of Scipio and Venice, Cayuga County, New York





Viewpoint 112 | Panorama Panorama composition panning west to northeast



Viewpoint 112 | Single Frame

View looking northwest from State Route 90 in the Town of Genoa, Cayuga County

Landscape Similarity Zone: Agricultural/Rural Residential

**Distance Zone:**Background

Visually Sensitive Resource(s):
VSR ID # 24. Scenic Route 90 State
Scenic Byway,
VSR ID # 32. Erie Canalway National
Heritage Corridor,
VSR ID # 146. Lester Farmstead

**Coordinates:** 42.66931°N, 76.48765°W

Elevation: 1,252 feet

#### **Agricola Wind Project**

Towns of Scipio and Venice, Cayuga County, New York





Viewpoint 113 | Panorama

Panorama composition panning southeast to southwest



View looking south from Island Park in the Town of Owasco, Cayuga County

**Landscape Similarity Zone:** Owasco Lake

**Distance Zone:**Background

Visually Sensitive Resource(s): VSR ID # 50. Owasco Lake

Coordinates: 42.90267°N, 76.54037°W

**Elevation:** 715 feet

Viewpoint selected for photosimulation development

Viewpoint 113 | Single Frame

### **Agricola Wind Project**

Towns of Scipio and Venice, Cayuga County, New York

